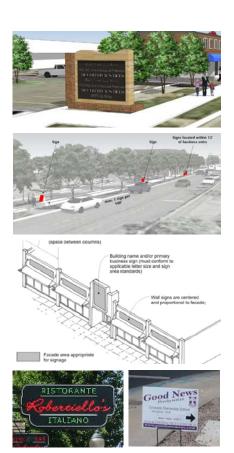

## Sign Design & Reed/Gilbert: A Consultant's Perspective






Sign Code Update: Finding the Sweet Spot between Flexibility & Clutter Management

May 26, 2015 by Bob Bengford Category: Planning Advisor , Sign Control





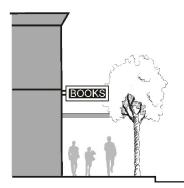
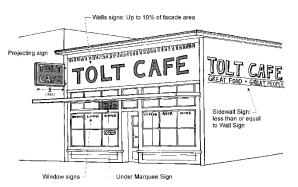


Table 16.75.080(A)(6). Maximum freestanding sign height and area.

Total ROW Frontage of Parcel (on each streets)	Allowable Sign Area (white/very light background) Allowable Sign Area (shaded or dark background)		Maximum Height (white/very light background)	Maximum Height (shaded or dark background)	
< 200 Feet	24 sq. ft.	40 sq. ft.	6 feet	7 feet	
200 - 399 Feet	36 sq. ft.	54 sq. ft.	7 feet	8 feet	
400 - 599 Feet	50 sq. ft.	70 sq. ft.	8 feet	9 feet	
600 - 799 Feet	60 sq. ft.	80 sq. ft.	8 feet	10 feet	
800 - 999 Feet	66 sq. ft.	88 sq. ft.	9 feet	12 feet	
1000 Feet and >	72 sq. ft.	96 sq. ft.	9 feet	15 feet	







### City of Lacey

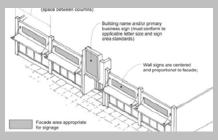
Sign Ordinance Audit Review + Update
Adopted February 12, 2015



#### Review + Update







### Purpose

- Improvement of storefront and business identity and recognition.
- Sign compatibility with various zoning districts

Issue:
Business
visibility
along major
corridors



# **Issue:**Minimize clutter



### Issue: Electronic messaging signage





# Issue: A-Frame & Feather Signs



### Project Theme

 Integrating greater sign code flexibility while strengthening sign design provisions

### Solutions

# Allow MORE freestanding signs



3. <u>Permitted number of signs.</u> One sign is permitted per frontage, per property. Additional freestanding signs shall be permitted per Table 16.75.080(A)(3) below[b28].

Table 16.75.080(A)(3). For properties with more than 500 feet of frontage, additional freestanding signs are permitted per the separation standards below.

Applicable Speed Limit	Minimum Separation		
Less than 35 mph	150'		
35-45 mph	200'		

#### **EXISTING CODE**

#### Allow LARGER freestanding signs



#### Permitted Sign Sizes - Monument Signs

	Total ROW Frontage of Parcel (on all streets)	Allowable Sign Area	Allowable Sign Structure Size	Maximum Height	Number Permitted
	< 200 Feet	24 sq. ft.	40 sq. ft.	5 feet	1
Ï	200 - 399 Feet	36 sq. ft.	54 sq. ft.	6 feet	1
	400 - 599 Feet	50 sq. ft.	70 sq. ft.	7 feet	1
	600 - 799 Feet	60 sq. ft.	80 sq. ft.	7 feet	1 @ entrances / 2 max.
	800 - 999 Feet	66 sq. ft.	88 sq. ft.	8 feet	1 @ entrances / 2 max.
	1000 Feet and >	72 sq. ft.	96 sq. ft.	8 feet	1 @ entrances / 2 max.

Large shopping centers (>30 acres & 350,000sf floor area) can have a 30' tall freestanding sign with 300sf

#### PROPOSED CODE

### Allow LARGER freestanding signs

Total ROW Frontage of Parcel (on each streets)	Allowable Sign Area (white/very light background))	Allowable Sign Area (shaded or dark background)	Maximum Height (white/very light background)	Maximum Height (shaded or dark background)
< 200 Feet	24 sq. ft.	40 sq. ft.	6 feet	7 feet
200 - 399 Feet	36 sq. ft.	54 sq. ft.	7 feet	8 feet
400 - 599 Feet	50 sq. ft.	70 sq. ft.	8 feet	9 feet
600 - 799 Feet	60 sq. ft.	80 sq. ft.	8 feet	10 feet
800 - 999 Feet	66 sq. ft.	88 sq. ft.	9 feet	12 feet
1000 Feet and >	72 sq. ft.	96 sq. ft.	9 feet	15 feet

Supplemental Freestanding sign provisions:

a. Signs that employ shaded, opaque or dark background and light colored lettering are allowed larger sign areas, as they are found to be less visually intrusive than signs incorporating white or very lightcolored background. See Figure 16.75.080(A)(6)(a) below for examples [b32].

Black Dark Shaded White

Sign Sign Sign

Figure 16.75.080(A)(6)(a). The black, dark, and shaded signs above qualify for the extra sign area and height specified in the shaded columns of Table 16.75.080(A)(6). The sign on the right with the white background is allowed (but doesn't qualify for the "bonus" sign area and height) and subject to the sign area/height in the unshaded columns above in Table 16.75.080(A)(6).









Supplemental Freestanding sign provisions:

Content Neutrality
Violation??

Sign

Sign

Sign



Figure 16.75.080(A)(6)(a). The black, dark, and shaded signs above qualify for the extra sign area and height specified in the shaded columns of Table 16.75.080(A)(6). The sign on the right with the white background is allowed (but doesn't qualify for the "bonus" sign area and height) and subject to the sign area/height in the unshaded columns above in Table 16.75.080(A)(6).

c. Center names for multi-tenant commercial centers are exempt from allowable sign area calculations specified above. Freestanding signs incorporating center names are allowed 15 percent greater sign height than specified above.


Incentives for including Center Names



c. Center names for multi-tenant commercial centers are exempt from allowable sign area calculations specified above. Freestanding signs incorporating center names are allowed 15 percent greater sign height than specified above.

# Content Neutrality Violation??

including Center Names





# **Issue:**Minimize clutter



#### **Proposed Solution:**

Use the "Street Graphics" approach for freestanding signs that reduces clutter and improves legibility by limiting the total amount of information on the sign







### Keeping It Simple

- Each word is one "item" of information
- Each graphic is one "item" of information
- Each grouping of numbers is one "item" of information

Center names are exempt







32 total "items"

10 total "items"

17 total "items"

# Proposed Approach:

Street graphics approach

	Items of Information				
	Sign Area				
Speed Limit	Up to 24sf	24-35.9sf	36-49.9sf	50-80sf	80sf+
25 mph	18	20	22	26	30
30 mph	14	16	20	22	25
35 mph	12	14	16	18	20
40 mph	10	11	12	14	15
Freeway	10	10	10	10	10



### Street graphics approach





30

Total

Items of

Information

B

### Street graphics approach

SPEED LIMIT



Total

Items of

Information

### C

Street graphics approach





20

Total

Items of

Information



### Street graphics approach

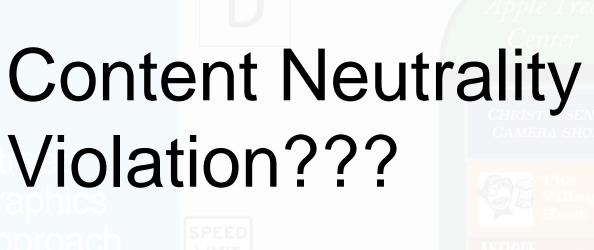








Total Items of Information







## Electronic messaging signage



#### **Proposed Solutions:**

- 1. Allow for digital signage to be integrated into freestanding signs provided conditions are included to limit clutter and negative visual impacts.
- 2. Allow for digital directories to provide greater sign display opportunities for individual businesses

Allow digital signage integration



Digital directory up to 50%

Allow digital signage integration



Up to 1/3 of sign for changing message signage (up to 50% for single tenant) Allow digital signage integration

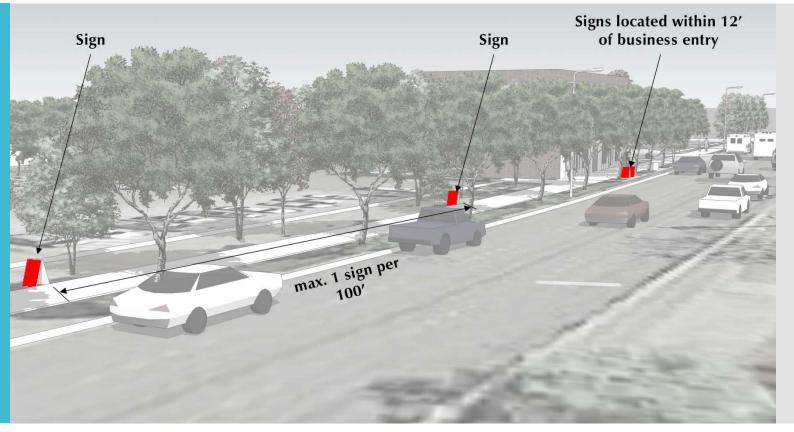


Up to 2/3 of sign for total digital signage

# Content Neutrality Violation??

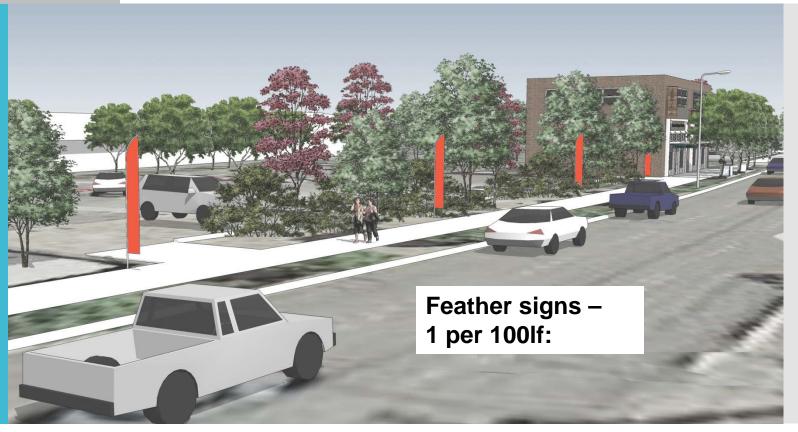
Digital directory up to 50%

### Sandwich Board Signs



Proposal

### Feather Signs



### Feather Signs

# Content Neutrality Violation??

Feather signs – 1 per 100lf:

### Questions?

#### Find the code: www.codepublishing.com/WA/Lacey/#!/Lacey16/Lacey1675.html#16.75 Google 📴 Outlook - bengford 🕒 🚳 Large lookoutlanding. 🤚 🧞 Seattle DJC.com local 🔞 7-Day Forecast for Lat 🥏 Washington City Mun 💌 Art Thiel | Sportspress 🕒 Cliff Mass Weather + TITLE 2 ADMINISTRATION AND + TITLE 3 REVENUE AND FINANCE Chapter 16.75 − ■ TITLE 4 (RESERVED) SIGN REGULATIONS + TITLE 5 BUSINESS LICENSES. REGISTRATION AND REGULATIONS Sections: + TITLE 6 EMERGENCY SERVICES 16.75.010 Intent + TITLE 7 ANIMALS 16.75.020 Definitions and abbreviations 16.75.030 Applicability + TITLE 8 HEALTH AND WELFARE 16.75.040 Administration + TITLE 9 PUBLIC PEACE, SAFETY AND 16.75.050 Prohibited signs 16.75.060 General sign provisions + TITLE 10 VEHICLES AND TRAFFIC 16.75.070 Permitted signs — ■ TITLE 11 (RESERVED) 16.75.080 Sign type standards + TITLE 12 STREETS AND SIDEWALKS 16.75.090 Residential district sign standards + TITLE 13 WATER AND SEWAGE 16.75.100 Temporary signs 16.75.110 Legal nonconforming signs + TITLE 14 BUILDINGS AND 16.75.120 Enforcement and sign removal CONSTRUCTION 16.75.130 Severability + TITLE 14 TABLES + TITLE 15 LAND DIVISION SHARE 16.75.010 Intent. + TITLE 15 TABLES The intent of this chapter is to promote public health, safety, and welfare through a comprehensive system of reasonable, effective, consistent, content-neutral, and nondiscriminatory sign standards and + TITLE 16 ZONING requirements, including the following purposes: + TITLE 16 TABLES DISPOSITION OF ORDINANCES TABLE A. Promote the goals and policies of the Comprehensive Plan; shing.com/WA/Lacey/#I/Lacey16/Lacey1675.html#16.75.110 B. Promote economic vitality of the city's business districts and corridors:

### Questions?

Bob Bengford AICP
MAKERS architecture and urban design
bobb@makersarch.com
206.652.5080

#### **Questions for Lacey Staff:**

Ryan Andrews, Planning Manager <a href="mailto:randrews@ci.lacey.wa.us">randrews@ci.lacey.wa.us</a> 360.412.3190